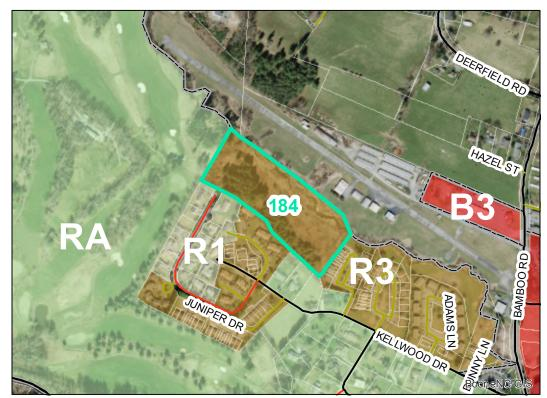
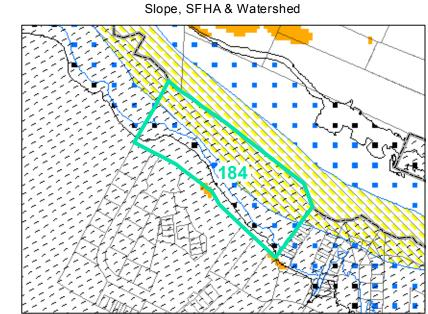
Map ID: 184

Parcel ID: 2920-00-9240-000 Tax Name: GREENE, JOHN E, GREENE, LENNIS



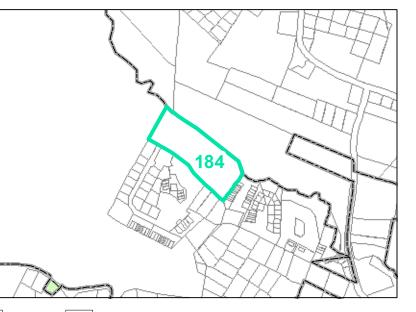


Corridor District & Viewshed

Jurisdiction:	Town of Boone
Zoning:	R3 Multiple-Family Residential
Acreage:	6.76
Address:	VACANT
Building Value:	\$0.00
Slope:	Steep
Special Flood Hazard Area:	Partial
Public Water Supply Watershed:	Full
Corridor District:	None
Viewshed Protection District:	None

TOWN LIMITS

STEEP (30-50%)



 0.2 PCT ANNUAL CHANCE FLOOD HAZARD S WS-II-CA
CORRIDOR DISTRICT AE WS-IV-CA

VIEWSHED PROTECTION AREA

VERY STEEP (>50%) 🚫 AE, FLOODWAY

WS-IV-PA

1