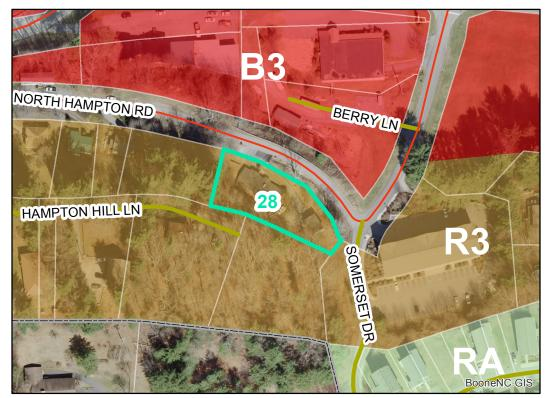
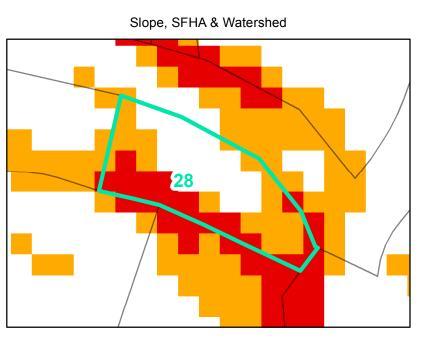
Map ID: 28

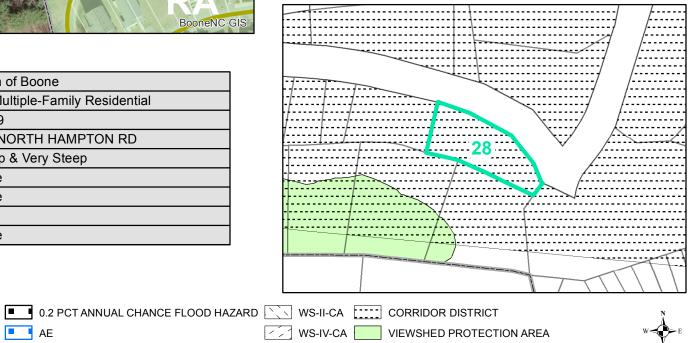
Parcel ID: 2910-99-4177-000 Tax Name: PORTER, S SCOTT



Jurisdiction:	Town of Boone
Zoning:	R3 Multiple-Family Residential
Acreage:	0.469
Address:	242 NORTH HAMPTON RD
Slope:	Steep & Very Steep
Special Flood Hazard Area:	None
Public Water Supply Watershed:	None
Corridor District:	Full
Viewshed Protection District:	None



Corridor District & Viewshed



VERY STEEP (>50%) 💦 AE, FLOODWAY

AE

TOWN LIMITS STEEP (30-50%)

WS-IV-PA